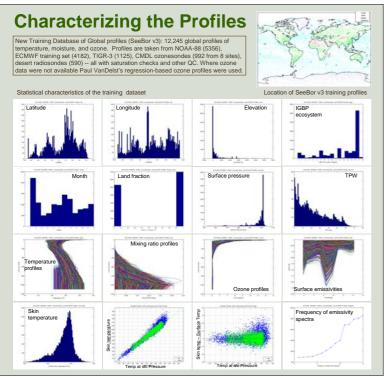
Global profile training database for satellite regression retrievals with estimates of skin temperature and ecosystem-based emissivity



Eva Borbas¹, Suzanne Wetzel Seemann¹, Hung-Lung Huang¹, Jun Li¹, and W. Paul Menzel² ¹Cooperative Institute for Meteorological Satellite Studies (CIMSS), University of Wisconsin-Madison ²NOAA/NESDIS Office of Research Applications, Madison, WI

Abstract

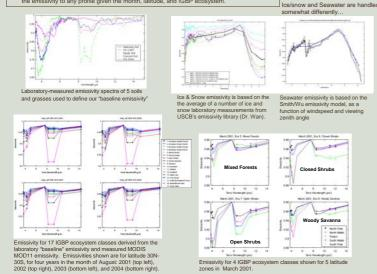
egression retrievals of atmospheric properties require a global dataset of temperature, moisture, and ozone profiles in addition to estimate skin temperature and emissivity to train the regression. A new data set consisting of 12,245 global profiles of temperature, moisture, an zone has been created, drawing from NOA-A-88, ECMWF, TIGR-3, ozonesondes, desert radiosondes. In addition, a skin temperature an missivity value has been assigned to each profile. In earlier satellite regression retrieval algorithms, skin temperature and emissivity we signed relatively randomly to each profile. In this poster, we present a more physical basis for characterizing the surface. Ski merature astimates are based on a study of the skin temperature/surface air temperature difference over different land types, and a glob cosystem-based emissivity is developed. Application of the database to MODIS retrievals will be presented.



Surface Emissivity

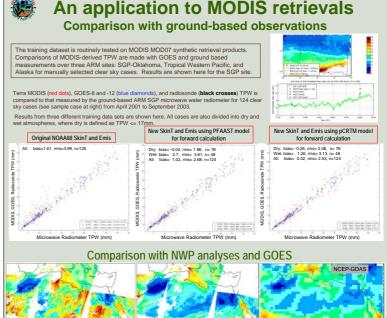
New Emissivity for 17 IGBP ecosystem groups, as a function of month and latitude band was

New Emissivity for 17 IGBP ecosystem groups, as a function of month and latitude band was created using MODIS MOD11 emissivity (see example at right) and laboratory measurements (UCSB and JPL emissivity libraries). Laboratory measurements of emissivity were used to choose the 7 inflection point wavelengths necessary to characterize the shape of most land surface emissivity spectra. Then, the laboratory emissivity ispectra of 5 common surface materials were averaged to derive an emissivity at these 7 wavelengths, called our "baseline" spectra. Fjoure (below left) shows the spectra from Nebraska, Oktahoma, Massachusetts, a sandy soil, and a dry grass spectra that were used to derive the baseline emissivity. Monthly averaged, global MODIS land surface emissivity at MOD11 product was used to find emissivity to assign to the training profiles. The emissivity at MOD11 product was used to find emissivity and tattude. This approach was performed for all Terra and Aqua MOD11 data for 4 years (Terra) and 2-1/2 years (Aqua), and a lookup table was generated to apply the emissivity to any profile given the month, latitude, and IGBP ecosystem.



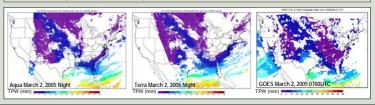
Global skin temperature over land is characterized as a function of surface air temperature, solar zenith angle (3 categories), and azimuth angles (8 categories). To build the relationship, skin temperature measurements from the the ARM SGP site in OK were used together with radiosonde data during the time period between April 2001 and October 2003. Solar Zenith >= 62 and <95 (sun within 28º above borizon Solar Zenith < 62 (sun within 62° of overhe Solar Zenith >= 95 ationships, as a funct ar zenith (3 categorie Solar Zenith Angle Skin T / Surface Air T relationship for the SGP CART site based on clear sky observations between April 2001 and October 2003. Points are colored by solar

Skin Temperature



MODIS: new Skin T & emis MODIS: old (NOAA88) skin T & emis Terra MODIS TPW (mm) for August 24, 2002 in the Sahara Desert region

MOD07 Terra and Aqua near-real time images and products (including temperature, lifted index, ozone, and mixing ratio) computed from direct broadcast data are used to generate comparisons with the MWR, and GOES at the SGP CART site and with GOES at SSEC. See these images and comparisons at http://cimss.ssec.wisc.edu/modis/mod07



Conclusions

Historically, synthetic regression retrievals have relied on training data sets that made little attempt to physically characterize the surface. In this poster, a new global training data set that combines profiles from a number of sources is presented. Associated with each profile in the data set is a physically-based characterization of the surface skin temperature and surface emissivity. Application of this SeeDer v.3 training data on MODIS MOD07 retrievals of total precipitable water show good improvement over the NOAA-88 training data set. With new training data and an updated forward model, the RMS difference between MOD07 TPW and the ARM SGP MWR was reduced from 4mm to 2.5mm.

Future Plans

Polie improvements: Handling of upper atmosphere above levels of existing radiosonde data, adding more global radiosondes
including improved desert radiosondes and more ozonesondes.
Surface: Include more years of MOD11 emissivity data to derive global ecosystem-based emissivity. Create non-ecosystem based
emissivity global tacs over all seasons. Expand skit memperature parameterization to include other areas of the globe.
<u>Radiance Bias</u>: Improve upon current radiance bias estimates using global clear sky radiance bias maps (now running as an

operational product). <u>Forward model</u>: Replace PFAAST with NOAA's pCRTM (formerly OPTRAN). Preliminary results using this model are shown above