# **AMV research activities at ECMWF**



## Katie Lean and Niels Bormann

Earth System Assimilation Section, ECMWF, Reading, United Kingdom

#### Geostationary changes

It has been an active 18 months for geostationary satellites with changes to 3 out of the 5 operationally used:

- Meteosat-8 replaced Meteosat-7 (2<sup>nd</sup> Mar 2017, Indian Ocean Data Coverage (IODC))
- Meteosat-11 replaced Meteosat-10 (20th Feb 2018, 0° service)
- GOES-13 removed (2<sup>nd</sup> Jan 2018) and GOES-16 monitored (18<sup>th</sup> Apr 2018, 75.2°W)

AMVs over the Indian Ocean have been a particular area of focus at ECMWF [1]. After the successful introduction of Meteosat-8, bringing improvements as a newer generation satellite, a subsequent investigation explored the benefit of assimilating other satellites with good coverage of the Indian Ocean region including FY-2E (86.5°E) and INSAT-3D (82°E). Despite variation in data quality, assimilation experiments revealed a lot of similarity in the forecast impacts.

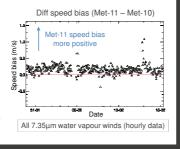
While the experiments confirmed the continued benefit of an Indian Ocean satellite, a challenging area at low levels for both the AMVs and model was identified in a localised region over the ocean. Investigation is ongoing and this has now been noted for further study in the latest NWP SAF monitoring report [2].

## Meteosat-11 replaces Meteosat-10

Meteosat-11 is the same generation as Meteosat-10 so the data quality was very similar as expected.

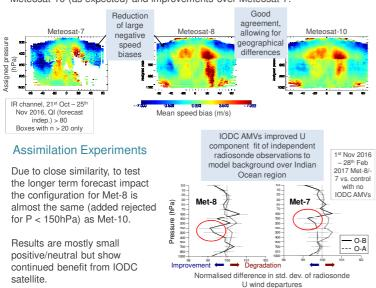
A small shift in the raw radiances (~0.2K) used in height assignment leads to Met-11 AMVs having similar wind speed but, on average, assigned higher pressures (~5hPa) than Met-10.


Results in small shift in speed bias with Met-11 less negative (more positive)



## Meteosat-8 replaces Meteosat-7


Moving from a 1st to 2nd generation Meteosat satellite results in many more AMVs available and better data quality. First guess departure statistics (observed - model background) show Meteosat-8 has very similar characteristics to Meteosat-10 (as expected) and improvements over Meteosat-7.





T+48 Normalised Difference in RMS vector wind error at 200hPa

#### All assimilated AMVs 12Z 25th Feb 2018



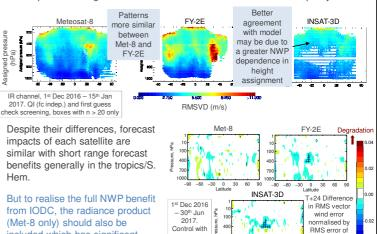
#### Current data use

Assimilated: Dual Metop A/B, Single Metop A/B, Himawari-8, t-8\*, Met-11\*, AQUA, NOAA-15, NOAA-18, GOES-15. OAA-19, SNPP\*

Monitored: GOES-16\*, FY-2E, FY-2G, INSAT-3D, COMS-1, TERRA \*New in operational system since July 2016

**IODC** options

Alternative IODC options were explored by inter-comparison of Meteosat-8, INSAT-3D and FY-2E. The differing imaging instruments and derivation techniques led to significant differences in AMV numbers and data quality.



no IODC

AMVs


#### Control with included which has significant positive impacts on humidity fields.

## Low level challenges

Meteosat-8 shows an area of apparent degradation at 850hPa localised over the Indian Ocean.

Mean wind analysis of control (850hPa) Change to mean wind analysis Met-8 - control (850hPa) +24 No change. Challenging area for both model and observations. Increasing AMVs Less wind forecast error assigned shear in with lead time AMV profile. too high? Nearby suggests model bias in radiosondes support more early part of variation. experiment U speed (m/s) Diff U (m/s) AMV- mode

Further investigation using MISR, CALIPSO and, later, Aeolus could help to verify the AMV heights




control

1

Impro

IODC AMVs act to increase the westward flow in the analysis with Met-8 showing the largest



Mean forecast error in u component at 850hPa: Met-8 expt

by the EUMETSAT

### References

[1] Lean, K. and N. Bormann. 2018: "Indian Ocean AMVs: Moving to Meteosat-8 and assessing alternative options". EUMETSAT/ECMWF Fellowship rogramme Research Report No. 46

[2] Warrick, F. and Cotton, J., 2018: "NWP SAF AMV monitoring: the 8th Analysis Report (AR8)", Available online at https://www.nwpsaf.eu/site/monitoring/windsquality-evaluation/amv/amv-analysis-reports

