

MINISTERIO DE AGRICULTURA, ALIMENTACIÓN Y MEDIO AMBIENTE





+

+

+

+ +

+ +

+

+

+

+ +

+ +

+ +

+ +

+ +

+

+

+ +



NWC SAF/High Resolution Winds AMV Software Version 2016

27th June 2016 Thirteenth International Winds Workshop

Monterey, United States

Javier García-Pereda

NWC SAF/AEMET

Madrid, Spain

(jgarciap@aemet.es)

Thirteenth International Winds Workshop - Monterey, United States, June/July 2016

Index

+ +

+ +

+ +

+ +

+ +

+ +

+ +

+ +



- I. NWC SAF/GEO Software package and High Resolution Winds → HRW v2016: Main improvements
 - → HRW in 2017-2022: Next phase
- **II. NWC SAF/GEO-Sounder New software package**
- **III. Interactions of NWC SAF with other institutions**

IV. NWC SAF/High Resolution Winds as "Stand alone AMV calculation software"



Eumetsat's Satellite Application Facility on Support to Nowcasting (NWC SAF) develops and distributes to Meteorological Services and Researchers NWC SAF/GEO Software Package.

It permits NWC SAF users (among other options) to calculate locally and in near real time <u>High Resolution Winds (HRW):</u>

> High density sets of Atmospheric Motion Vectors (AMVs) and Trajectories for near real time applications.

NWC SAF/GEO v2016 (latest version of the software package)

is ready for release in late Summer 2016

+ +

+ +

+ +

+ +

+ +

+ +

+ +

+ + + + + +

+ +

+ +

+ +

- > Initially defined as NWC SAF/GEO v2015, but to be released now due to several delays.
- > Already running at NWC SAF Helpdesk, only pending on a final review/authorization by Eumetsat for distribution to users.

+ +

+ +

+ +

+ +

+ +

+ +

+ +

+ +

+ +

+ +

+ +

+ +

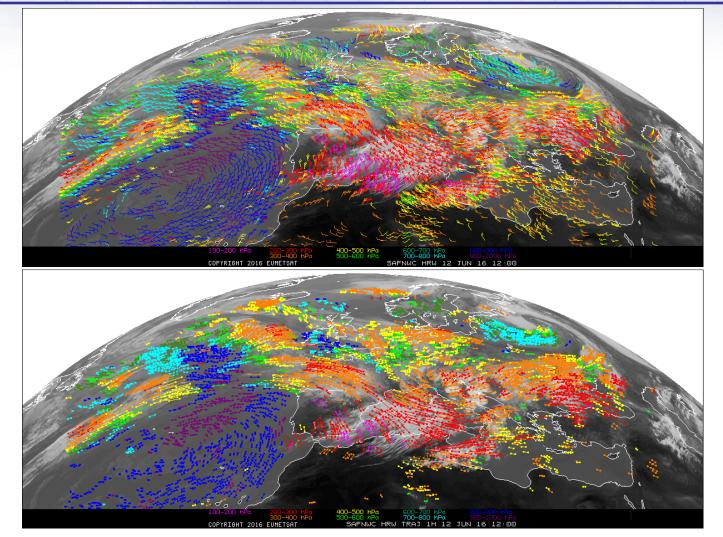
+ +

+ +

+ +







Example of NWC SAF/HRW v2016 AMVs (up) and 1 hour Trajectories (down) 12 June 2016, 12:00Z, Meteosat 10, European & North Atlantic region

Thirteenth International Winds Workshop - Monterey, United States, June/July 2016



Main changes in NWC SAF/GEO v2016 Software package:

1. A major redefinition of:

+ +

+ +

+ +

+ +

+ +

+ +

+ +

+ +

+ +

+ +

+ +

+ +

+ +

+ +

+ +

+ +

- The general library used by all NWC SAF/GEO Products for:
 - Reading/Processing of Satellite, NWP, Auxiliary data, Input/Ouput data.
 - Processing of Mathematical/Meteorological operations.
- Auxiliary common data used by all NWC SAF/GEO Products
 - Topographies, emissivities,...
- → Consequence of this:
 - A better homogenization of common processing tasks.
 - A simplification of the processing of any additional geostationary satellite series (processed through a common NetCDF data format, with software support by Météo France).

5

+ +

+ +

+ +

+ +

+ +

+ +

+ +

+ +

+ +

+ +

+ +

+ +

+ +

- AEMet **NWC SAF**
- 2. Official release of several new NWC SAF/GEO products (causing the largest extension of NWC SAF/GEO software since its start):
 - → Cloud Microphysics product (CMIC), providing:
 - Cloud phase

+ +

+ +

+ +

+ +

+ +

+ +

+ +

+ +

+ +

+ +

+ +

+ +

+ +

+ +

+ +

+ +

- Liquid water path

- Ice water path

- Cloud optical thickness
- Effective particle radius
- **Extrapolated Imagery product (EXIM)**, extrapolating Satellite/NWC SAF product images up to one hour into the future.
- → Automatic Satellite Image Interpretation Next Generation (ASII-NG), identifying specific meteorological phenomena.
- Convection Initiation (CI), showing the probability of cloudy pixels to become a thunderstorm.

+ +

+ +

+ +

+ +

+ +

+ +

+ +

+ +

+ +

+ +

+ +

+ +

+ +

+ +

+ +

+ +



Main improvements in NWC SAF/High Resolution Winds v2016:

- **<u>1. Recoding and verification of all HRW code</u> considering:**
 - > the new NWC SAF/GEO common library (NWCLIB) and
 - > the new NWC SAF/GEO Cloud product outputs (CT, CTTH, CMIC).
- 2. Provision of a detailed documentation of all HRW code
 - > through a "html handbook"

+ +

+ +

+ +

+ +

+ +

+ +

+ +

+ +

+ +

- with the support of Doxygen tool.
- > through comments explaining every single step of the C/Fortran code.

+

+

+ +

+ +

+ +

+ +

+ +

+ +

+ +

+ +

+ +

+ +

+ +

- +

+

-

Agencia Estatal de Meteorologia

The "Doxygen html handbook" permits simply with a web browser:

- To know the tasks and relationships of all functions inside HRW code.

+ +

- To identify all processes included inside HRW code.

This way, the algorithm is very easy for understanding and further development by all NWC SAF users.

File List Globala			
hrw_NWP Search.c File Reference	Function Documer	ntation	
GEOHRW PGE. More	Status hrw_NWP Search	(U_Int	num_nwp_levels,
#include "hrw.h"		U_Int	num_min_nwp_levels,
Go to the source code of this file.		Uto * Psing_region *	slot, region,
Functions		U_Int*	num_nwp_av_levels,
Status hrw NWP Search (U_int num_nwp_levels, U_int num_min_nwp_levels,		ohar* U_Int*	paramiabel, levels,
Uic 'slot, Paing, region 'region, U_int 'num_nwo_av Jevels, char 'paramiabel, U_int 'levels, Roat_32 "'iguess, U_byte 'nww_nate, interpoi_method 'nww_meth)		Float_32 *** U_byte * Interpol_method	nwp_rate,
Detailed Description)	
GEOHRW PGE.	hw_NWPSearch		
COPYRIGHT : 2015, EUMET3AT, All Rights Reserved	Parameters		
PRODUCED BY: GMV Aerospace and Defence/Agencia Estatal de Meteorologia, Spain	(in) num_nwp_l	levels (3_sho	rt) Total number of NWP levels
This Software was developed by GMV and AEMET within the context of the Batelille Application facility on support to Nowcasting	(in) num_min_r (in) slot	wp_levels (3_sho (Utc *))	rt) Minimum number of levels available for NWP use Slot date
and Short Range Forecasting (NA/C SAF), under the Cooperation	(4n) region	(Psing,	_region 1) Region struct for the Brightness temperature (
Agreement dated on 29 June 2011, between EUMETSAT and AEMET.	(in) paramiabel		NWP parameter label code to be retrieved at ") Pressure levels with NWP data
PROJECT : NWC 8AF		avallab	ole for the given NWP parameter
UNIT NAME : GEO-HRW	(evt) num_nwp_0	av_levels (0_sho	nt ") Number of pressure levels with NWP data ble for the given NWP parameter
FILE : hrw_NWP Search.o	(out) guess	(Float_)	32 ***) NMP data for all levels for the given NMP parar
TYPE : source	(out) nwp_rate (out) nwp_meth		e ") NWP Interpolation rate defined for the given variable (_method ") NWP Interpolation method defined for
FUNCTION : Reads the NWP data for a given NWP variable	tows; map_meth		en variable
Definition in file hrw_NWP Search.o.	Returns		
	OK		re below the number of required NWP levels
	ERROR - Variables	for which NWP da	ata are needed could not be retrieved
	from the HRW cont (default file \$3.4FN		HRWetmi
<pre>% [</pre>	2/		
<pre>/* Beaking = f be corresponding full unial for used /* the given NB size and IntEGUITION (INTEGUITION UNIA (INTEGUITION (INTEGUITION (INTEGUITICI))))))))))))))))))))))))))))))))))</pre>			

Thirteenth International Winds Workshop - Monterey, United States, June/July 2016

+

+

+

+

+

+

3. Modification of AMV height assignment with the Cloud Microphysics: Several studies suggested to consider AMVs at a level lower than the cloud top (P.Lean et al., Á.Hernández-Carrascal, K.Salonen & N.Bormann, 2014)

AFMET

NWC SAF

+

+

+

+

+

+

+ +

- +

+

+

- +

+

+

+

+

A relationship is found to exist between the "AMV best fit pressure level" and the "Cloud depth", considering next steps:

→ "AMV Cloud phase" (CPh_{AMV})

+ +

+ +

+ +

+ +

+ +

+ +

+ +

+ +

+ +

+ +

+ +

+ +

+ +

+ +

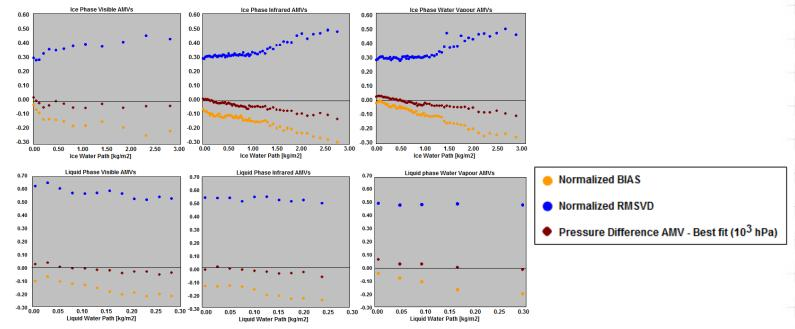
+ +

"AMV Liquid water path" (LWP_{AMV}) for liquid AMVs "AMV Ice water path" (IWP_{AMV}) for ice AMVs

are calculated considering pixel information provided by **NWC SAF/Cloud Microphysics product (during daytime only!)** and the formulas provided by "CCC height assignment method".

- → Displaying for "Ice phase AMVs" (up) / "Liquid phase AMVs" (down)
 - NBIAS NRMSVD Pressure difference with best fit level against IWPAMV/LWPAMV

AMet



NBIAS more negative for larger IWP_{AMV}/LWP_{AMV} values NRMSVD larger for larger IWP_{AMV} values

≈ Linear relationship of Press.Diff.with best fit level against IWP_{AMV}/LWP_{AMV} Best fit at lower levels of atmosphere except for small values of IWP_{AMV}/LWP_{AMV}

Thirteenth International Winds Workshop - Monterey, United States, June/July 2016

r saf

+ +

→ Defining a linear correction of the AMV pressure level with this relationship Pressure difference with the best fit level(IWP_{AMV}/LWP_{AMV}), and comparing AMV statistics (Europe & Mediterranean region, Jul 09-Jun 10)

AMET

NWC SAF

	HRW v2013	Cloudy	Cloudy	Cloudy	Cloudy	Cloudy	Cloudy	Cloudy	Clear	All
	(Jul 2009-Jun 2010)	HRVIS	VIS06	VIS08	WV062	WV073	IR108	IR120	Air	AMVs
HRW	NC	47280	100836	91677	189804	262992	251524	252375	43004	1239492
	SPD [m/s]	16.14	11.04	11.04	23.51	21.28	19.58	19.74	16.52	19.01
v2013:	NBIAS	-0.10	-0.18	-0.18	-0.06	-0.08	-0.12	-0.11	-0.00	-0.10
	NMVD	0.31	0.42	0.42	0.26	0.28	0.30	0.29	0.33	0.31
	NRMSVD	0.38	0.50	0.50	0.32	0.35	0.37	0.36	0.40	0.38
	HRW v2016 with Microph	Cloudy	Cloudy	Cloudy	Cloudy	Cloudy	Cloudy	Cloudy	Clear	A11
	HRW v2016 with Microph. (Jul 2009-Jun 2010)	Cloudy HRVIS	Cloudy VIS06	Cloudy VIS08	Cloudy WV62	Cloudy WV73	Cloudy IR108	Cloudy IR120	Clear Air	All AMVs
						ĩ		- The second		AMVs
HRW	(Jul 2009-Jun 2010)	HRVIS	VIS06	VIS08	WV62	WV73	IR108	IR120	Air	AMVs
	(Jul 2009-Jun 2010) NC	HRVIS 31630	VIS06 97221	VIS08 87177	WV62 256951	WV73 331831	IR108 313072	IR120 317120	Air 48509	AMVs 1483511
HRW v2016:	(Jul 2009-Jun 2010) NC SPD [m/s]	HRVIS 31630 16.64	VIS06 97221 10.51	VIS08 87177 10.48	WV62 256951 22.78	WV73 331831 20.80	IR108 313072 18.53	IR120 317120 18.67	Air 48509 16.64	AMVs 1483511 18.70 -0.08

> All parameters improve, although some of them in a limited way.

> The method can imply a retuning with Cloud type (cirrus \leftrightarrow cumulus/stratus)

Thirteenth International Winds Workshop Monterey, United States, June/July 2016



- 4. Adaptation of HRW algorithm to GOES-N satellite series (GOES 13, 14, 15):
 - > First geostationary satellite series apart from MSG, with which NWC SAF/High Resolution Winds can be used (initial step for the adaptation to other Geostationary series later on).
 - > This process proves that NWC SAF/GEO software, and specifically HRW product, can work very well with other Geostationary satellites.
 - > AMVs extracted from:

+ +

+ +

+ +

+ +

+ +

+ +

+ +

+ +

+ +

+ +

+ +

+ +

+ +

+ +

+ +

- 0.6 µm Visible channel (1 km resolution).
- 10.7 µm Infrared channel (4 km resolution).
- 6.5 µm Water vapour channel (4 km resolution).

+

- +

+ +

+ +

+ +

+ +

-

+ +

+ +

+ +

+ +

+ +

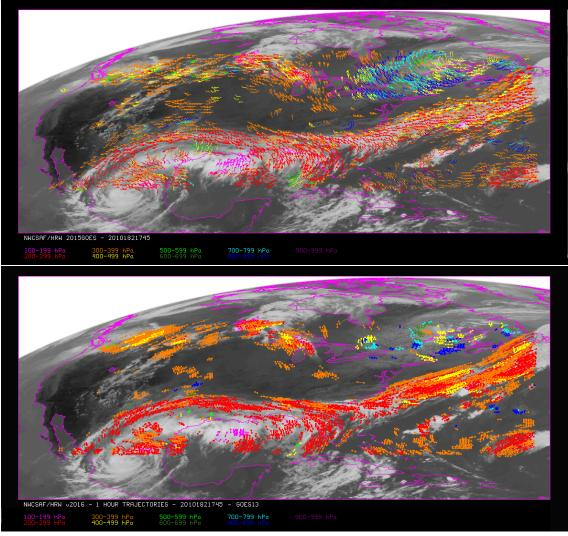
+ +

+ +

- +







Example of NWC SAF/HRW v2016 AMVs (up) and 1 hour Trajectories (down) for 1 July 2010, 17:45Z, GOES 13, United States region

Thirteenth International Winds Workshop - Monterey, United States, June/July 2016

13

+ +

+ +

+ +

+ +

+ +

+ +

+ +

+ +

+ +

+ +

+ +

+ +

> All processes similar for GOES-N series AMVs except Microphysics correction:

AMet

NWC SAF

- Smaller number of satellite channels permit the calculation of all NWC SAF/Cloud products except Cloud microphysics.
- > Two default configurations for AMVs/Trajectories with GOES-N series:
 - Every 15 minutes in the United States region.
 - Every 30 minutes in the North America region. (Other options possible, configurable by the user)

> Calculating AMV statistics (United States region, Jul 10-Jun 11):

HRW v2016 without Microph.	Cloudy	Cloudy	Cloudy	Clear	All
(Jul 2010-Jun 2011)	VIS07	WV65	IR107	Air	AMVs
NC	5849	205757	208726	47253	467585
SPD [m/s]	22.34	24.46	22.98	15.31	23.00
NBIAS	+0.00	-0.03	-0.08	-0.00	-0.05
NMVD	0.25	0.27	0.29	0.35	0.28
NRMSVD	0.31	0.33	0.36	0.48	0.36

Validation statistics similar to those of MSG satellites

+ +

+ +

+ +

+ +

+ +

+ +

+ +

+ +

+ +

+ +

+ +



- 5. Option of additional AMV/Trajectory output using NetCDF format:
 - ➔ A discussion was started in Autumn 2014 in the IWWG mailing list about a possible common NetCDF format for all AMV producers
 - Currently only NOAA seems to be providing it.
 - EUMETSAT plans about this AMV NetCDF output still not clear (Simon Elliott suggested IWWG defines first the corresponding format).
 - HRW will for the moment provide its specific NetCDF AMV outputs.

Suggestion: Discussion at this Winds Workshop about a common NetCDF AMV format?

+

+

+

+

+

+

+

- +

- +

+ +

+ +

+ +

+ +

- +

+

NWC SAF/HRW in 2017-2022: Next phase



NWC SAF proposal for next phase (CDOP3, 2017-2022) is approved by the Eumetsat Council this month of June.

Evolution for "NWC SAF/High Resolution Winds":

- **1.** Adaptation to additional geostationary series:
 - > Himawari 8/9 (v2018, next release).
 - > GOES R/S (later on).

+ +

+ +

+ +

+ +

+ +

- > MTG-Imager (version for "day 1", when it becomes operational, \geq 2020).
- \rightarrow Due to the similarities in the "Next generation geostationary imagers", once the adaptation to the first one of them is made (Himawari 8/9), the adaptation to the rest of them will be very straightforward (including other possible satellite series).

➔ Processing based on the conversion (with tools provided by Météo France) of satellite data to a common NetCDF input, able to process all satellites. Thirteenth International Winds Workshop Monterey, United States, June/July 2016

+

+

+

+

+

+

+

+

+ +

+ +

+ +

+ +

+ +

+ +

+ +

+ +

+ +

+ +

+ +

+ +

+ +

+ +



Evolution for "NWC/GEO High Resolution Winds" software:

- 2. Increase of temporal/spatial density of AMVs, specially at low levels (v2018).
 - \rightarrow More evaluation of smaller tracer sizes/temporal gaps.
 - Option for "Mixed method considering Nominal and Rapid scan", with AMVs calculated in Nominal scan cycles, with Tracking verification considering Rapid scan cycles.
- **3.** Inclusion of additional techniques in the AMV calculation process. → Option for "NOAA/NESDIS Nested tracking technique".
- 4. Research on additional AMV Quality estimates → Option for "Mesoscale Quality indicator". → Option for "New Speed/Level error estimates".

+

- +

+ +

+ +

+ +

+ +

+ +

+ +

+ +

+ +

+ +

+ +

+ +

+ +

- +



NWC SAF/GEO-Sounder will include AMV retrieval in a version for "day 2":

1. Considering MTG-S/IRS Level 1 Images

+ +

+ +

+ +

+ +

+ +

+ +

+ +

+ +

+ +

+ +

+ +

+ +

+ +

- 2. Considering MTG-S/IRS Level 2 Vertical profiles
 - → Contributions by M.Á.Martínez, X.Calbet & J.García-Pereda.
 - Collocated MTG-I/FCI AMVs and MTG-S/IRS winds can be used together to overcome difficulties, due to the lower resolution of MTG-S/IRS images (4 km) and the issue of navigation of MTG-S/IRS data.
 - → Work on AMV retrieval starts in the second half of 2016.

Interaction with other institutions suggested for needs/development.

Thirteenth International Winds Workshop - Monterey, United States, June/July 2016

NWC SAF

+

- +

- +

+ +

- +

- +

- +

- +

- +

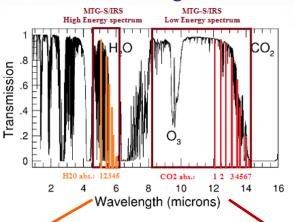
- +

- +

- +

- +

1. AMV retrieval considering MTG-S/IRS Level 1 Images



Procedure based on using parts of MTG-S/IRS spectr. with higher to lower absorption by H₂O/CO₂.

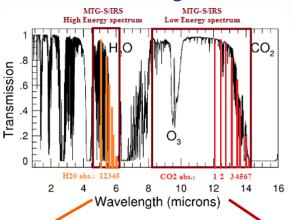
NWC SAF

Progressive scan
of atmosphere
detecting first
high levels of
clouds/humidity only,
and lower levels later on.
→ Useful for the
AMV height assignment.

H₂O Abs. w. IASI (4.7–6.1µm/1650–2143 cm⁻¹) CO₂ Abs. w. IASI (12.1-14-3 µm // 697-824 cm⁻¹)

Thirteenth International Winds Workshop - Monterey, United States, June/July 2016

1. AMV retrieval considering MTG-S/IRS Level 1 Images



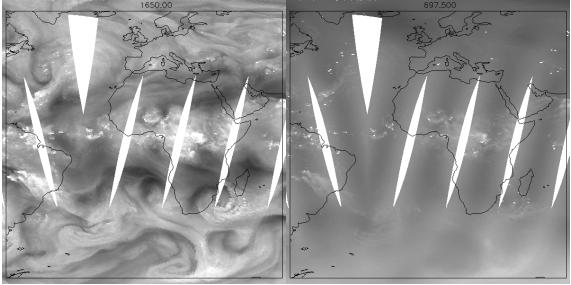
Procedure based on using parts of MTG-S/IRS spectr. with higher to lower absorption by H₂O/CO₂.

NWC SAF

It is important to define very well the used wavelenghts, so that they strictly have a progressively lower degree of H_2O/CO_2 absorption.

H₂O Abs. w. IASI (4.7–6.1µm/1650–2143 cm⁻¹)

CO2 Abs. w. IASI (12.1-14-3 µm // 697-824 cm⁻¹)



Thirteenth International Winds Workshop - Monterey, United States, June/July 2016

+ +

+ +

+ +

+ +

+ +

+ +

+ +

+ +

+ +

+ +

+ +

+ +

+ +

+ +

+ +



2. AMV retrieval considering MTG-S/IRS Level 2 Vertical profiles NWC SAF will be able to:

1. Use the Eumetsat MTG-S/IRS Level 2 Vertical profiles → Based on Physical retrieval and ECMWF model.

2. Generate its own MTG-S/IRS Level 2 Vertical profiles

- → Based on a Statistical estimation and any model provided by the user, for all MTG-S/IRS regions, with much less use of CPU.
- → Possibly based on linear regression using collocated NWP Temperature/Humidity & MTG-S/IRS Level 1 data.

for the extraction of Winds and Wind profiles.

+ +

+ +

+ +

+ +

+ +

+ +

+ +

+ +

+ +

+ +

+ +

+ +

+ +

+ +

+ +

+ +

+ +

+ +

+ +

+ +

+ +

+ +



2. AMV retrieval considering MTG-S/IRS Level 2 Vertical profiles At this moment (initial step):

Work based on tuning the calculation of Winds and Wind profiles considering equivalent High Resolution NWP Model profiles.

→ Using NWP resolution as near as possible to the 4 km/30 min. MTG-S/IRS resolution.

+ +

+ +

+ +

+ +

+ +

+ +

+ +

+ +

+ +

+ +

+ +

+ +

+ +

+ +

- +

Interactions of NWC SAF with other institutions

AEMet **NWC SAF**

Some interactions are possible between NWC SAF and other AMV producers:

1. Extension of HRW algorithm to other options:

- Extension to other GEO satellites,...

+ +

+ +

+ +

+ +

+ +

+ +

+ +

+ +

+ +

+ +

+ +

+ +

+ +

+ +

- Integration of methods developed by other AMV algorithms,...
- Collaborations to compare methods/algorithms,...

Financiation of tasks possible through Visiting Scientist activities.

2. Implication in the next AMV Intercomparison study:

- NWC SAF could participate again in the coordination and financing of the next AMV Intercomparison Study.
- Economic resources for this limited up to February 2017, but wider later on in NWC SAF CDOP-3 phase.

+ +

+ +

+ +

+ +

+ +

+ +

+ +

+ +

+ +

+ +

+ +

+ +

+ +

+ +

+ +

- 3. Opportunity to use the displacement of Meteosat 8 to 41.5°E in late 2016 (depending on Eumetsat Council decission this week) for AMV studies
 - → Use of all capabilities of MSG satellites at two locations 40° apart (although a verification is needed on the usability and stability of this old satellite at this location).
 - → Option to compare for HRW AMVs:

+ +

+ +

+ +

+ +

+ +

+ +

+ +

+ +

+ +

+ +

+ +

+ +

+ +

+ +

+ +

- AMV height calculated with the purely geometric stereo method
- AMV height calculated with CCC method + NWC SAF/CTTH outputs
- Best fit height against NWP model winds/Radiosounding winds (All of them could be different!)

A Visiting Scientist Activity can be defined to finance this study. We are looking for a specific candidate, with experience in this field.

Thirteenth International Winds Workshop - Monterey, United States, June/July 2016

NWC SAF

+ +

+ +

+ +

+ +

+ +

+ +

+ +

+ +

+ +

+ +

+ +

+ +

+ +

+ +

+ +

HRW as "Stand alone AMV calculation software"

+ +

+ +

+ +

+ +

+ +

+ +

+ +

Due to its characteristics and its ease to be obtained/understood/run locally, **NWC SAF/HRW** was proposed at previous "International Winds Workshops" as "Stand alone AMV calculation software" available for all AMV researchers and users.

Its good validation results by independent studies (MetOffice AMV Monitoring, 2014 AMV intercomparison study) and the additional improvements in validation shown by NWC SAF/HRW v2016 should be enough to convince any researchers about the use of HRW algorithm.

For any questions/suggestions please contact me here at any moment or at:

Javier García Pereda

jgarciap@aemet.es

www.nwcsaf.org

NWC SAF

+

+

+

+

+

+

+

+

+

+