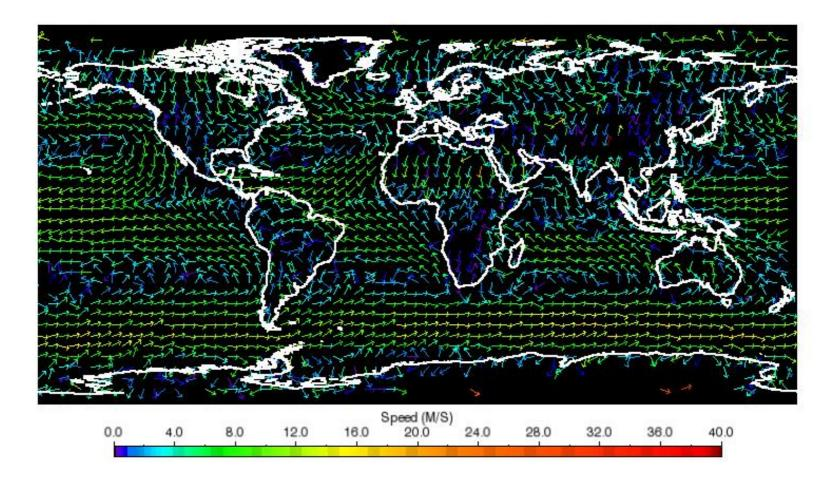
### **MISR Winds**

## **Roger Davies**

MISR low-level winds, annual 2008



#### 11th International Winds Workshop

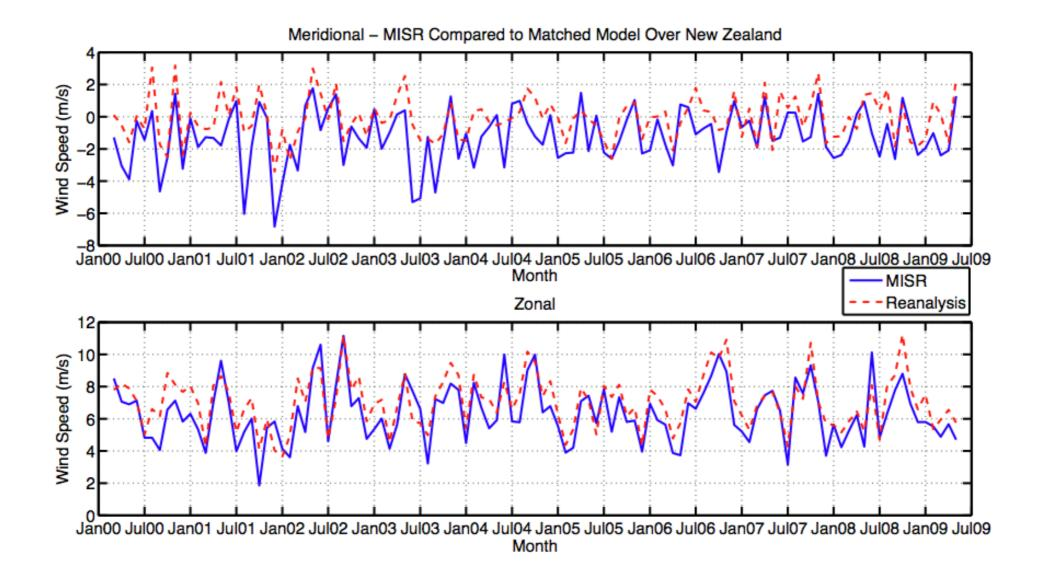
#### a retrospective

- we really just wanted albedos from multi-angle measurements
  - but these measurements must be co-registered to the same dynamic reference height
- so we had to get dynamic cloud-top heights
  - but it takes 7 minutes to measure all angles, and clouds move
- so we had to unscramble the along-track cloud motion from height parallax
- Horváth and Davies 2001 showed how to do this
- since then there has been 10+ years of improved algorithms
  - and over a decade of measurements

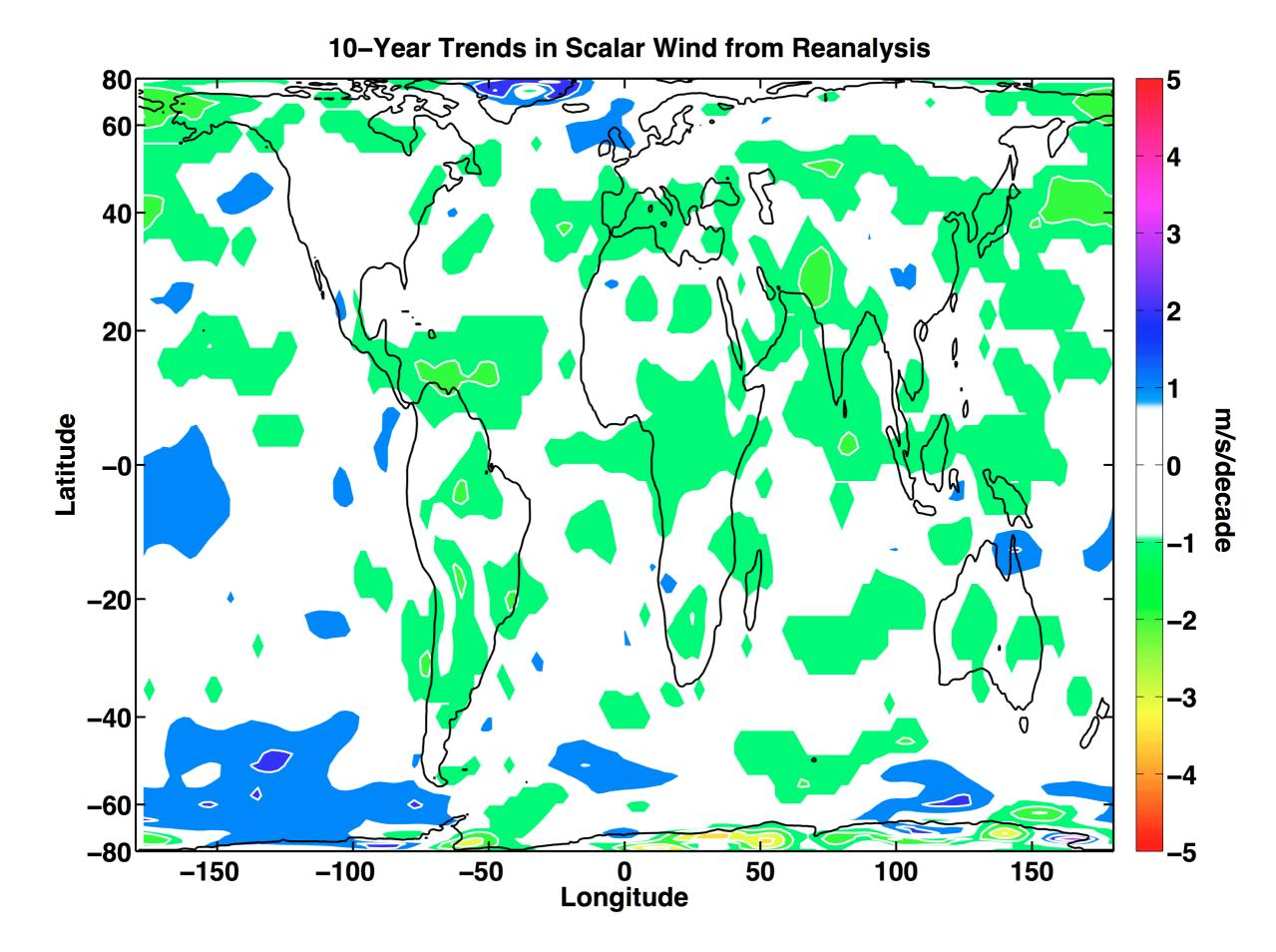
## Terra/MISR: 10-year Climate Data Records

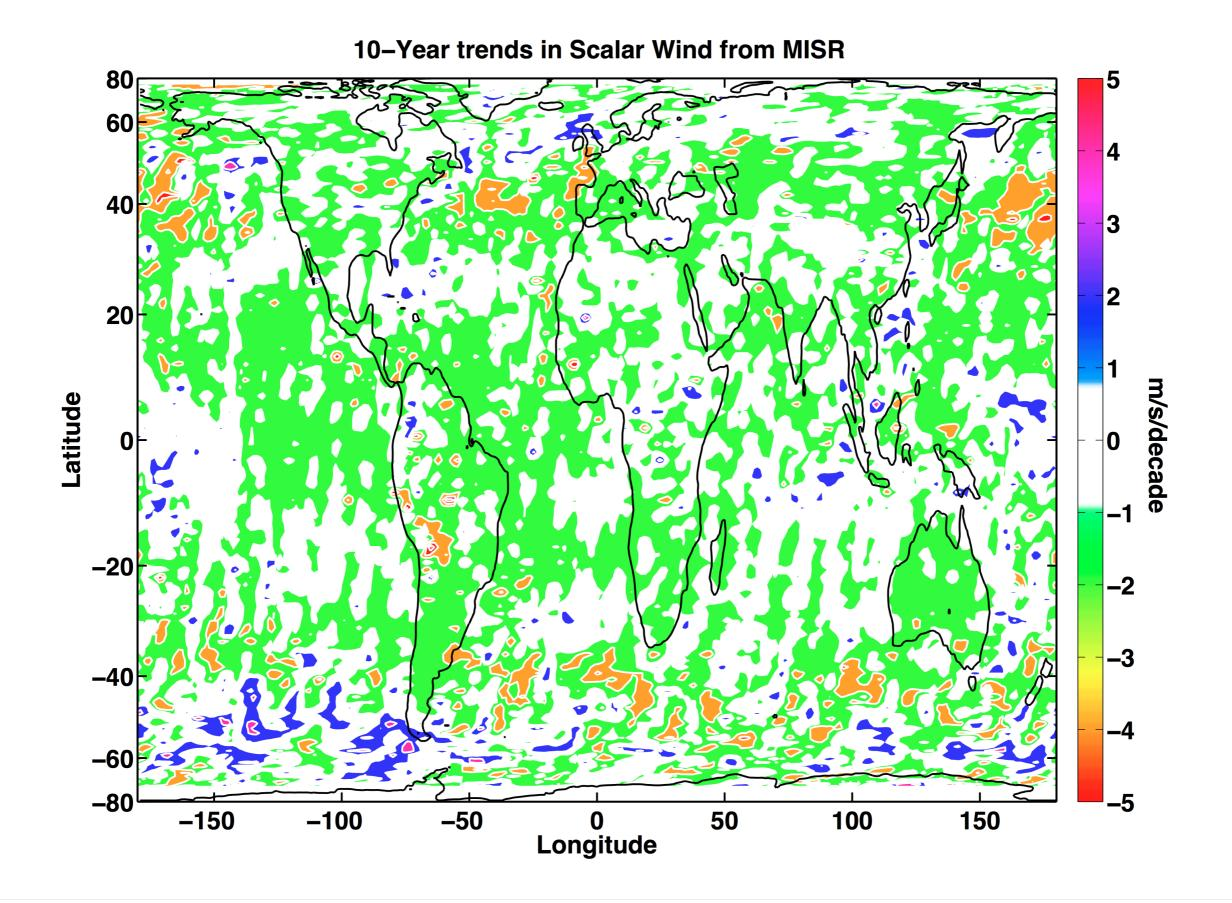
- cloud-top heights (from March/2000)
  - cloud fraction by height
  - at 1.1 km
- height-resolved cloud motion vectors (from March/2000)
  - at 70.4 km
- top-of-atmosphere albedos (from May/2000)
  - spectral, equivalent broadband, local, restrictive or expansive too
  - at 35 km
- summarized into 140x300 km blocks, ≈140blocks/orbit, ≈420 orbits/month

### New Zealand Average Winds Over Ten Years



#### 11th International Winds Workshop





# retrospective summary

- the global fluctuation analysis seems to be useful as is, and of interest to climate change studies
  - MISR and reanalysis generally agree on the decadal changes, with MISR showing more regional detail
  - a lower background wind speed (-1 m/s/decade) is a reasonable consequence of polar warming
  - with less surface wind over ocean, expect higher Bowen ratios
  - the decrease is greater (up to -4 m/s/decade in North Pacific)
  - an increase 2-3 m/s/decade in Southern Oceans
    - The seasonal Antarctic sea ice is exanding, which seems to be the cause of this.

# prospective

- Improved algorithms

   Horvath, Muller, Moroney
- Reprocessing with new algorithms
- Near real time prospects

   For discussion